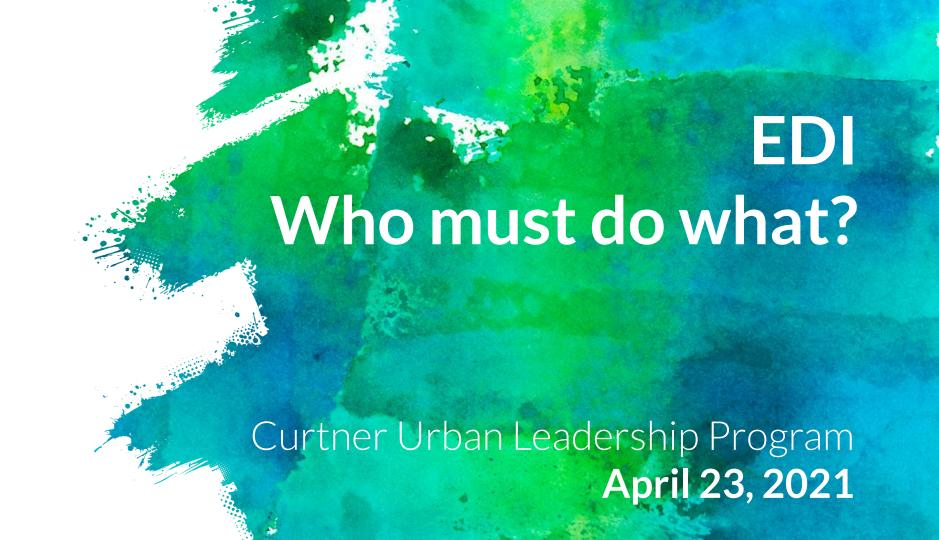






EQUITY, DIVERSITY, AND INCLUSION (EDI)



Land Acknowledgement

Acknowledging the traditional territories of host Nations has been a practice common to Indigenous nations and peoples for generations. Toronto is the traditional territory of many Indigenous groups, including Anishnabeg, the Chippewa, the Haudenosaunee, and the Wendat peoples. Toronto is situated on the lands of the Mississaugas of the Credit First Nation and the Haudenosaunee Confederacy, and part of the Dish with One Spoon Treaty. Toronto is home to many diverse First Nations, Inuit and Métis peoples.

Many of us here today are visitors and settlers on this land. Recognizing and honouring the land and space we occupy helps us to conceptualize our different roles as treaty people, and how we can better uphold our responsibilities to each other, and to the earth, land and waters.

Team



Hilary Black
Planner
Ministry of Municipal
Affairs & Housing



Hailey Quiquero Structural Designer Entuitive Consulting Engineers



Christian Jattan *Planner*Dillon Consulting



Kumsa Baker Campaigns Director TCBN



Paul Nichols Intermediate Planner Toronto Lands Corp.



Simone Hodgson Senior Project Manager Bousfields Inc.



Surbhi Kamboj *Urban Designer*B+H Architects



Agenda

8:30 - 9:00 am: Recap & Overview of Regent Park - 30 minutes

9:00 - 10:00 am: Panelists Conversation - 60 minutes

10:00 - 10:05 am: Break - 5 minutes

10:05 - 10:50 am: Workshop - 45 minutes

10:50 - 10:55 am: Break - 5 minutes

10:55 - 11:30 am: Report Back - 35 minutes

11:30 - 12:00 pm: Team Handoff - 30 minutes

12:00 - 12:30 pm: Town Hall Discussion - 30 minutes





Who has to do what?

Regent Park developer makes space for homegrown retailers

Land **Developers**



Urban Planners

Squamish Nation moves Vancouver forward with transformative Senakw project





Local **Businesses**

Elected Officials

Community Leaders

The power of geographic solidarity in winning fair economies



Solidarity has long been a standing principle of social justice advocates, but in the face of the current crisis of inequality and the concentration of power and money, solidarity is an essential ingredient of change. This was the message at a day-long workshop the Power Lab recently convened with a multitude of organizers, from public transit activists based in Scarborough to community benefits advocates based in Jane-Finch, on how to strengthen our collective fight for fair economies

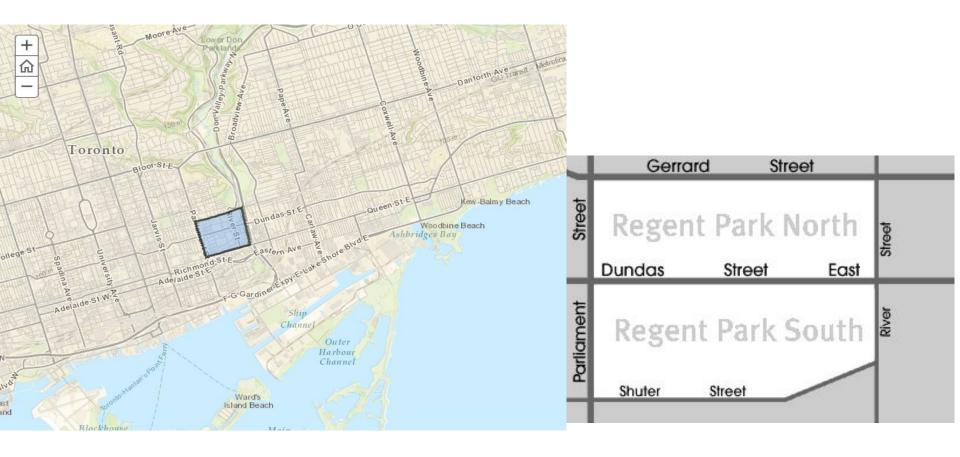
Case Study: Regent Park

A Brief History and Background





Location - Regent Park



History of Settlement and Immigration



Graham Bezant. 1968 Toronto Star Archives



Architect J.E. Hoare Jr. 1948 City of Toronto Archives Series 1311, File 561



Architect J.E. Hoare Jr. 1957 - RAIC Journal



Bob Olsen, 1968 - Toronto Star Archives

Community Taking Action



Don Dutton, 1970 - Toronto Public Library Archives

2005 - Regent Park Revitalization Plan





Present Day - Regent Park





Lena Sanz Tovar, 2019

Alamy Stock Photo, 2018

TCHC Development Timeline

- 1995 Tenants approach Toronto Community Housing about Revitalization
- 2005 City Council approves the Revitalization of Regent Park
- 2005 Toronto Community Housing selects Daniels as development partner for Phase 1 after a public Request for Proposal (RFP) process.
- 2007 City Council passes Social Development Plan, developed with residents
- 2009 Phase 2 construction begins
- 2012 Phase 1 completed
- 2014 Phase 3 construction begins
- 2018 Phase 2 completed
- 2018 RFP process begins for to select a developer partner for Phases 4 and 5
- 2020 Tridel selected as developer partner for Phase 4 and 5, includes a requirement for a Community Benefits Agreement (CBA)
- 2023 Phase 3 completed (estimated)

Panel



Heela Omarkhail VP, Social Impact Daniels Corporation



Kyle KnoeckZoning Manager, East
Section
City of Toronto



Joyce HoToronto Community
Housing Corporation
(TCHC)



Ismail Afrah Resident Leader, Regent Park


2 Audite de la constante de la

Panelists Conversation

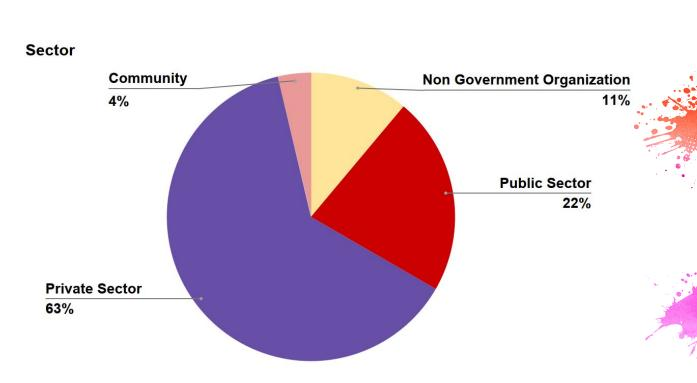
Let's have a chat.



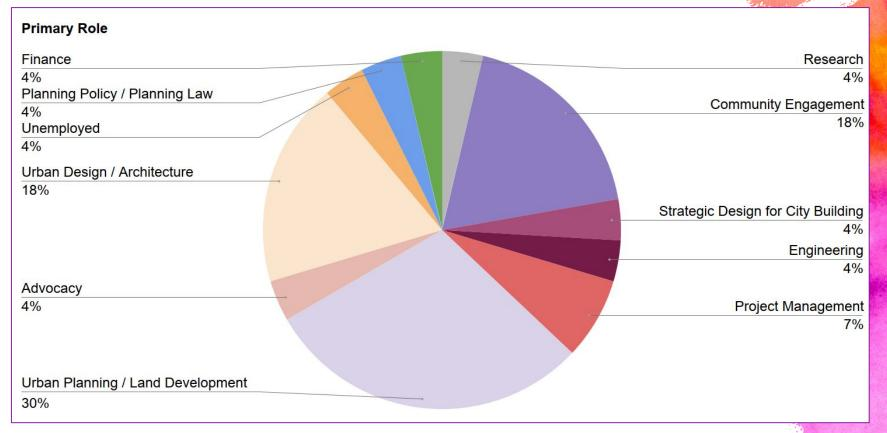




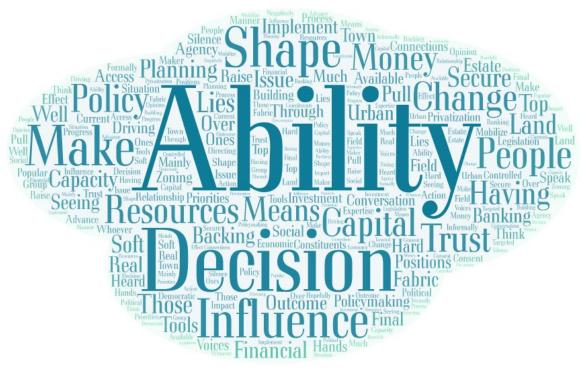
EDI Survey Participants



EDI Survey Participants



How you defined Power



EDI Survey - Key words when you defined "Power" in the urban planning process



How you defined Power

EDI Survey - Key words when you defined "Power" in the urban planning process

"Who is driving the conversation on a planning issue."

"Ability to shape formally or informally decisions."

"Capacity to make and influence decisions."

"Power is mainly controlled by whoever has the most <u>money and pull</u> in decision making process."

"People having trust in you."

"The ability to shape real estate and planning decisions, investment, and priorities."

"Shaping change and seeing the outcome."

Components of Power:

<u>Influence</u>

× An individual or group's ability to have an effect on external processes, people, and urgency (time) that is in their best interest.

Resources / Capital

× The degree to which an individual or group has capacity of financial resources or social capital to pursue a desired outcome.

Responsibility / Duty

× An individual or group's requirement to look after a subject matter and take appropriate actions in a timely manner.

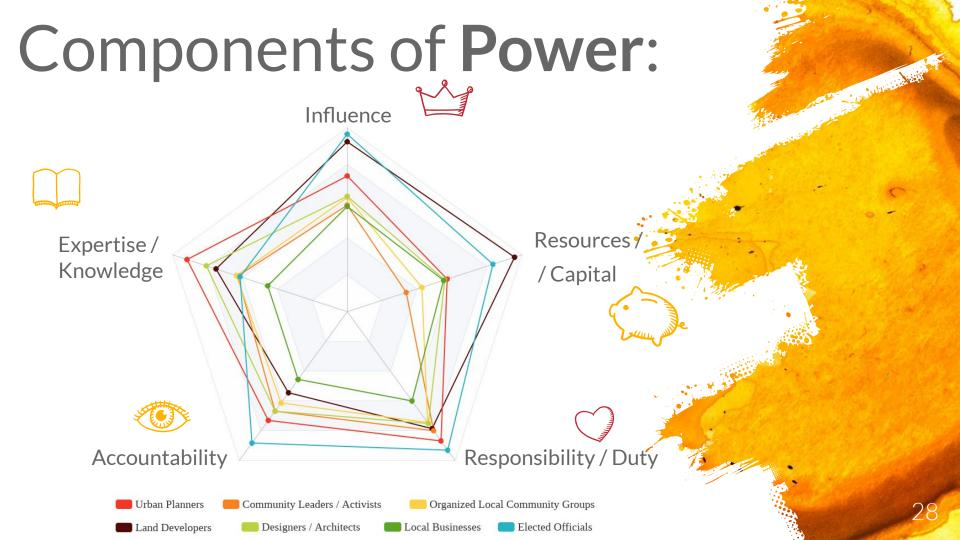
Accountability

× The degree to which an individual or group is held responsible for their actions and requirement to justify their actions to others.

Expertise / Knowledge

× An individual or group's level of technical expertise, lived experiences, skills and/or knowledge in urban planning related fields and ability to approve or control or comment on proposals.





Workshop

Purpose

To leverage our cohort's diverse backgrounds, experiences, and perspectives to reflect on the perceived power dynamics in planning and offer recommendations on what the system should look like, how power can be shifted or reallocated, and how various industry stakeholders may make use of the power they have as it relates to EDI in planning.

